Kodiak Trails Update

By Travis Cooper

Island Trails Network

Since 2006, ITN has been a member based 501 (c)(3) non profit organization.

Our Mission: To develop, maintain, and promote sustainable trails, waterways, shorelines and access to those resources throughout the Kodiak archipelago through action, advocacy, and education.







Trails Update

- → Near Island

 Circumnavigate the island based on comprehensive development plan
- → Saltery Cove
 One of the longest multi-use trails on the Island
- → Connecting Community

 Financial sponsors for a group that wants an off road path connecting Kodiak's largest communities

- Near Island is part of the City of Kodiak and trails are part of Near Islands development plan, as well as conservation areas.
- Balancing green space with industrial/corporate use
- Active development has required monitoring and advocacy over the years
- Funded: largely through donations, the city has provided gravel at no cost



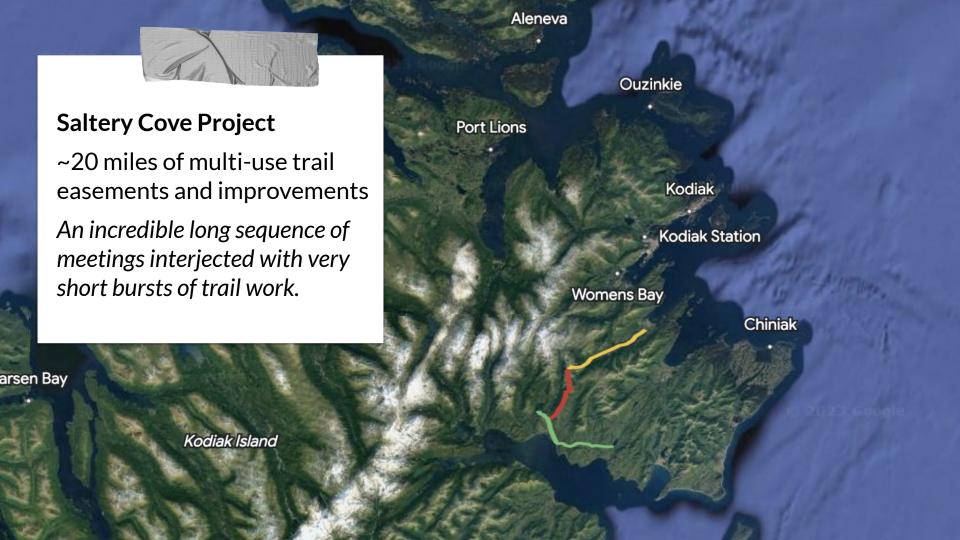


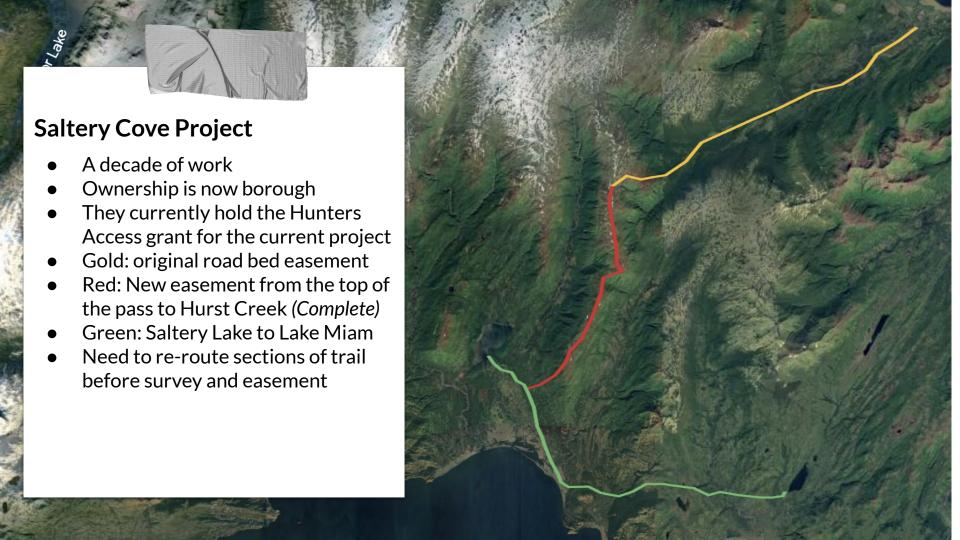
South End Trail

Running Community!

- Rotary International
- Private donors
- Community service from travelying X-Country teams
- North End, no significant work
- South End hardening projects

Illustration by Marcus Dunbar

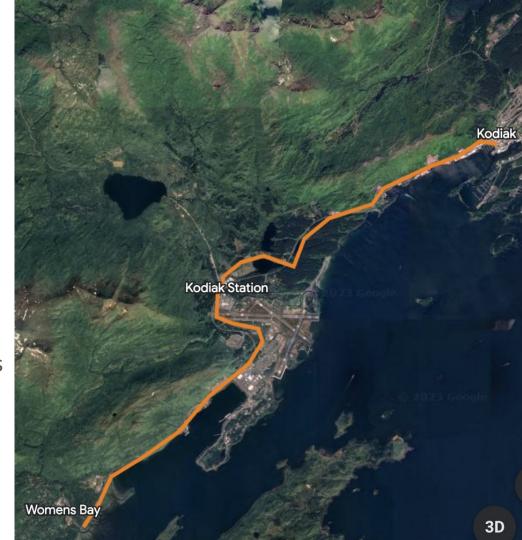


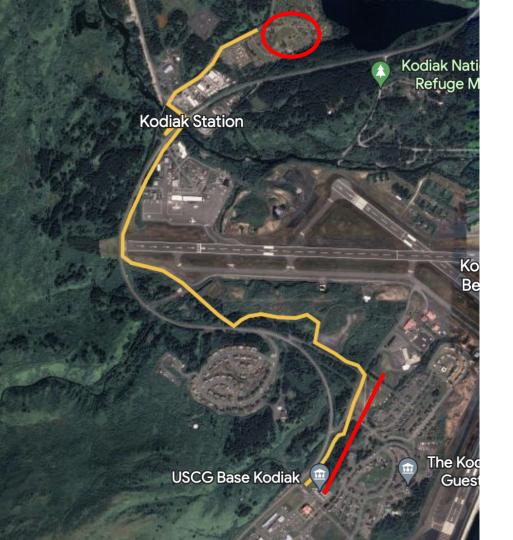


Connecting Community

A small group of local advocates and volunteers.

Vision: Have an off road path that connects Kodiak's largest communities on the road system: Kodiak, Coast Guard Base, & Womens Bay





Current Stage: 2.5 mile

Coast Guard: currently expanding housing in red circle

First ¼ mile complete: 6' wide reused asphalt = \$7 per linear foot



Womans Bay Safety...

Co-Stewardship with Native Corporation and public entity

Safety

Bear/bird viewing

Recreation

